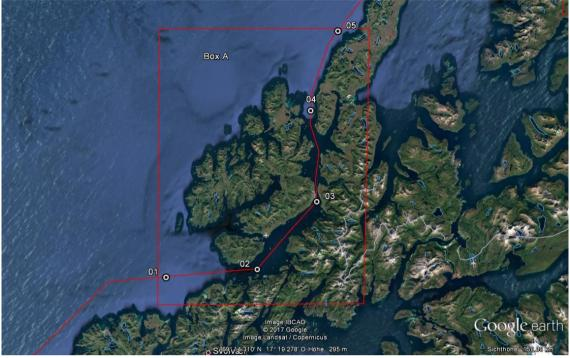
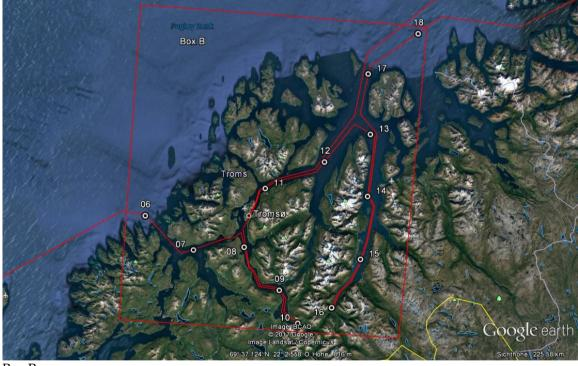
4. <u>ATTACHED CHART</u> showing (on an <u>appropriate</u> scale) the geographical area of intended work, positions of intended stations, tracks of survey lines, positions of moored/seabed equipment, areas to be fished Areas of planned operations

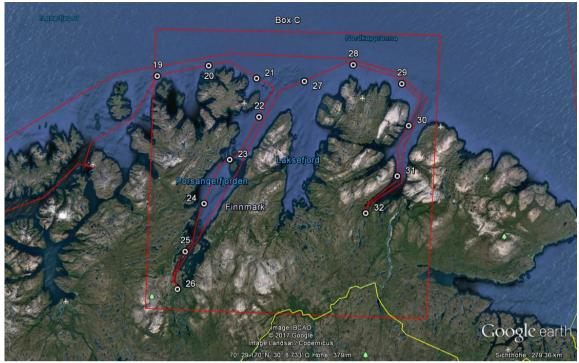


Box A









Box C

Chart of the geographical area of intented work marked with red boxes, including underway measurements. Prelimnary positions (see also Table 1) of water sampling stations are shown in red but final positions might be subject to sea-state and weather condition.



Cruise overview.